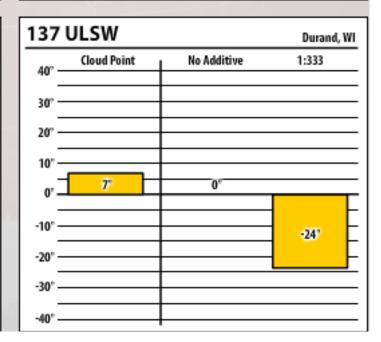


Wisconsin

137	ULSW			Madison, WI
40° -	Cloud Point	No Additive	1:1000	1:500
30° -				
20° -				
10° -				
0' -	3°	3°		
-10° -				
-20° -			-31"	27'
-30° -				
-40° -				

137	ULSW		Merrill, WI
40°	Cloud Point	No Additive	Untreated
30"			
20° —			
10° —			
0' —	0,	0°	-6"
-10° —			
-20° —			
-30° —			
-40° —			

ULSW		Green Bay, WI
Cloud Point	No Additive	1:1000
0°	-2°	
		-15'
	Cloud Point	Cloud Point No Additive






Wisconsin - 2

Pow	er Service		Amherst, WI
40° —	Cloud Point	No Additive	None Given
30° —			
20° —			
10° —			
0' —	0°	0°	
-			
-10° —			1 F
-20° —			-40'
-30° —			1
-40° —			

Jntr	eated		Amherst, V
40° —	Cloud Point	No Additive	None Given
30" —			
20° —			
10° —			
0' —		0.	
-10° —			
-20° —			-40'
-30° —			
400			

Pow	er Service		Amherst, WI
40° —	Cloud Point	No Additive	None Given
30° —			
20° —			
10° —			
0' —		0.	$\overline{}$
-10° —	-8"		-22'
-20° —			
-30° —			
-40° —			



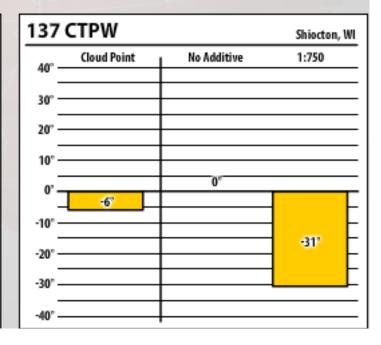


Wisconsin - 3

Untr	eated		Madison, WI
40' —	Cloud Point	No Additive	None Given
30" —		+	
20° —		1	
10° —		1	
0' —		0°	
-10° — -20° — -30° —	-40"		-40"
-20° —	-40"		-401

137	CTPS		Shiocton, WI
40° —	Cloud Point	No Additive	1:750
30°			
20° —			
10° —			
0' —	-2°	0°	
-10°			.29'
-20°			- 127 E
-30° —			
-40° —			

Pow	er Service		Merrill, WI
40° —	Cloud Point	No Additive	1:1000
30° —			
20° —			
10° —			
0' —		0,	
-10° —	-6"		
-20° —			-33'
-30° —			
-40° —			





Wisconsin - 4

