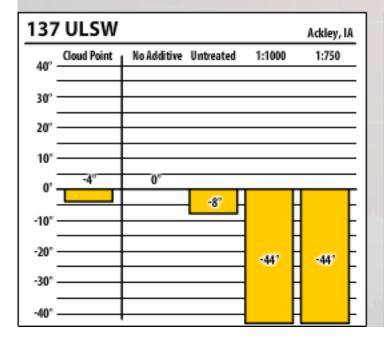



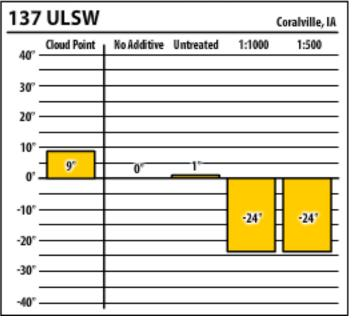
lowa

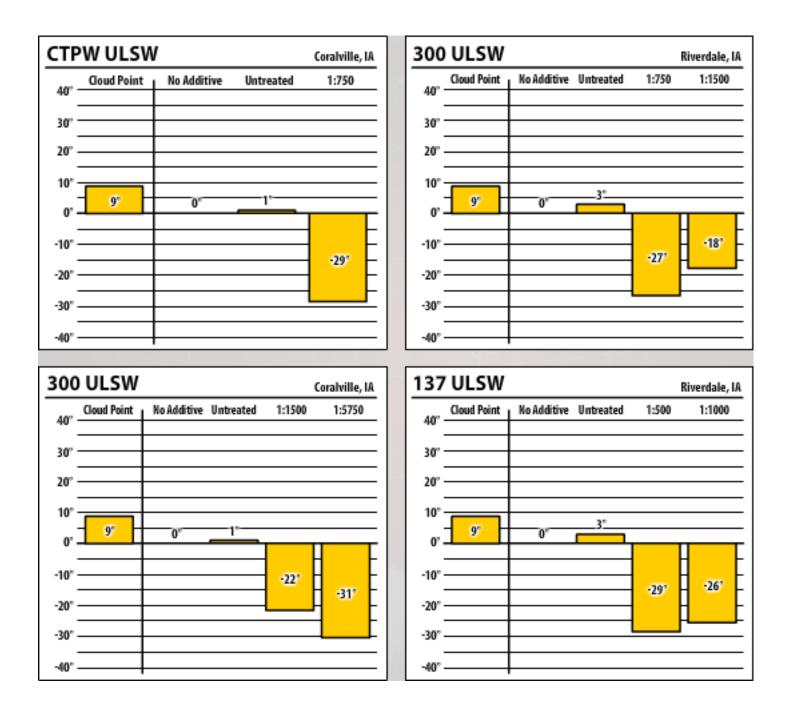
Soy Shield Cresco, IA **Cloud Point** No Additive 1:500 40° 30° 20° 10° 0. 0' -10° -20° -401 -30° -40° -

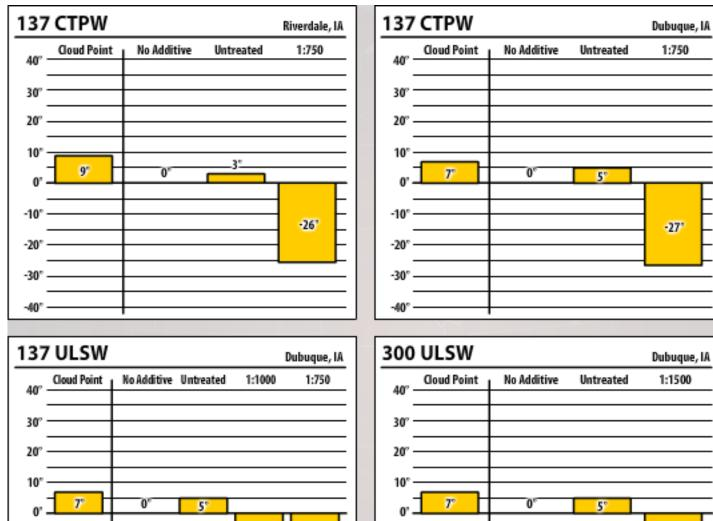


February 2016









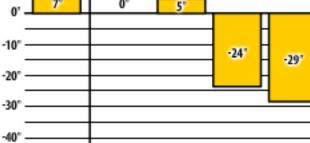
-10° -

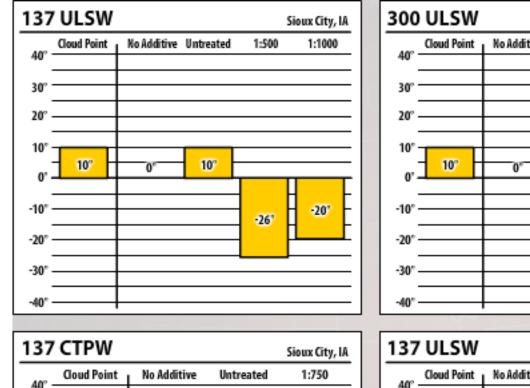
-20° —

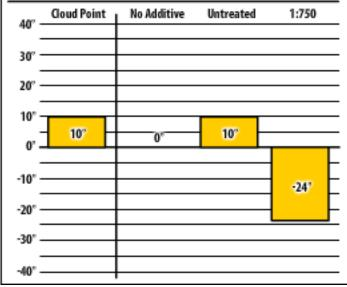
-30° —

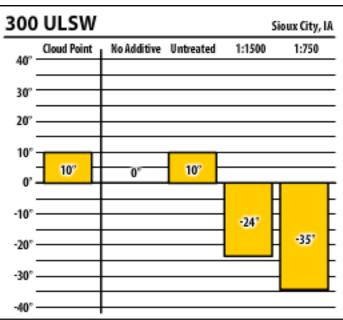
-40° _____

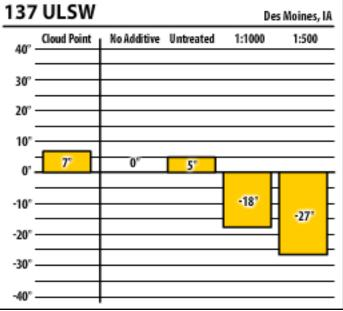
-24"

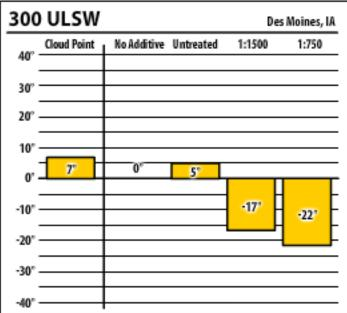












40° -

30" ----

20° -

10° -

0" -

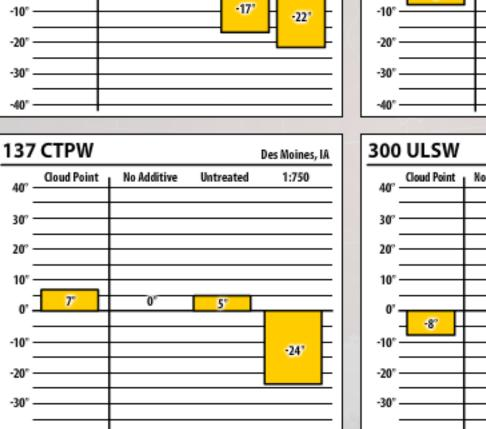
-10° -


-20° -

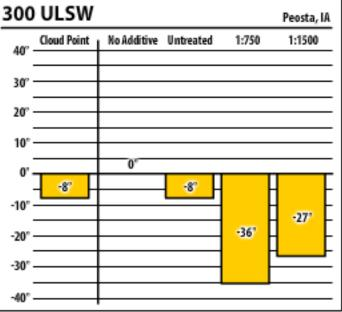
-30° -

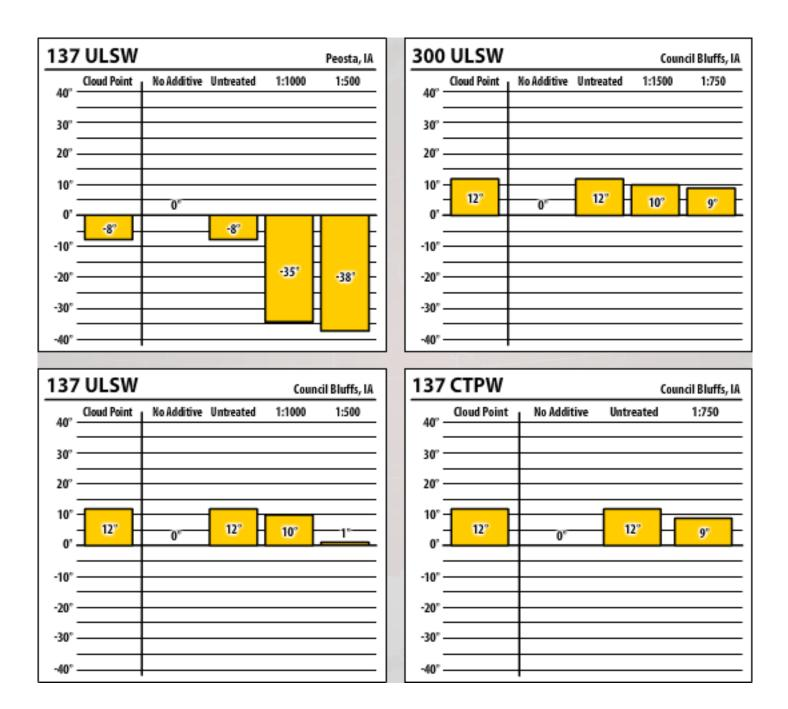
-40° --

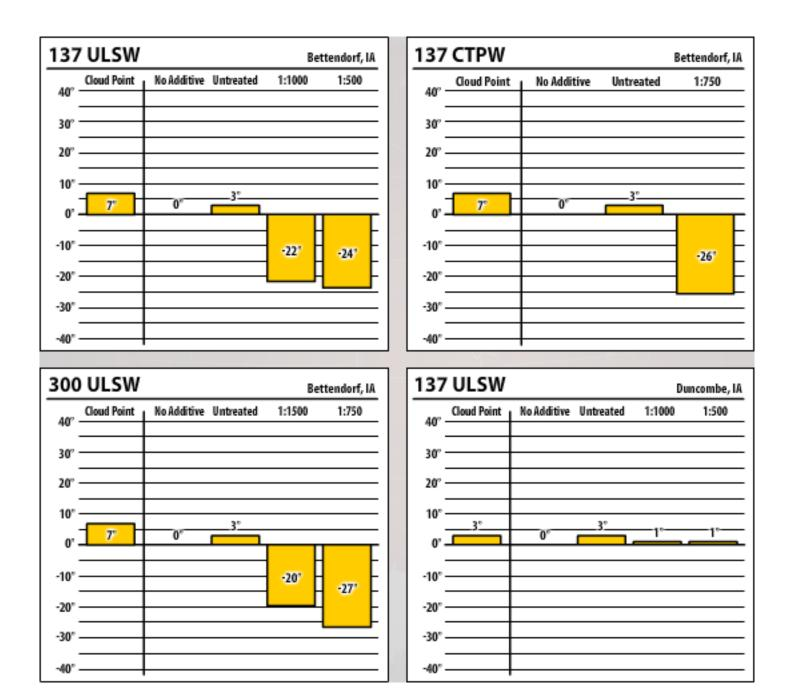
7°




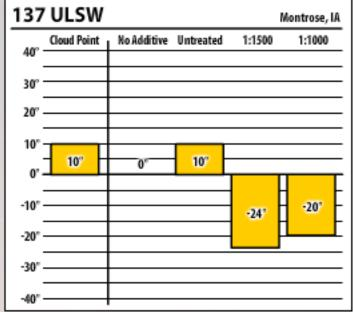





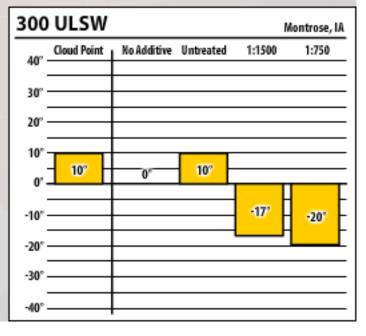




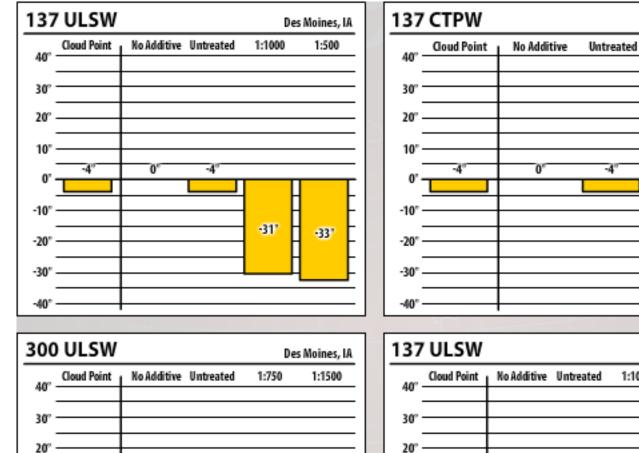












Н

Ħ

H

-317

-29"

10° -

0"

-10° -

-20° -

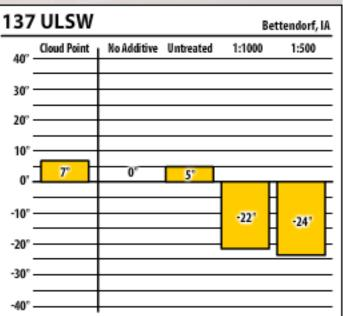
-30° -

-40° -

 -4°

0°

 -4°



Des Moines, IA

1:750

-35'

