



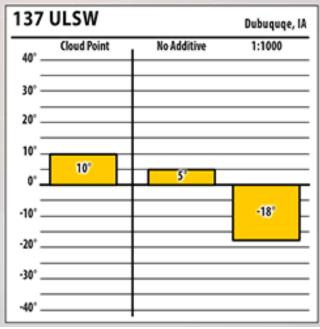
## Iowa


## January 2017

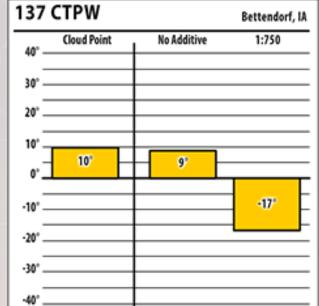






137	ULSW			Bloomfield, IA
40° -	Cloud Point	No Additive	1:750	1:500
30° -				
20° .				
10°.				
0°.	0,-			$\overline{}$
-10°		Nan"	-24°	-24"
-20°.				
-30°.				
-40°				




























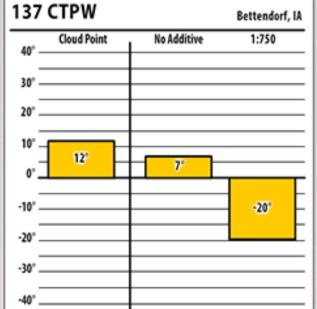

















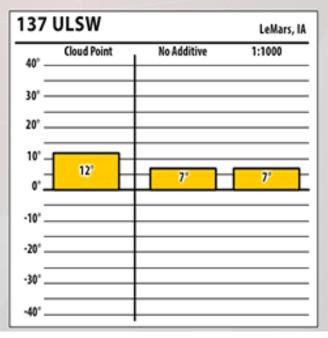


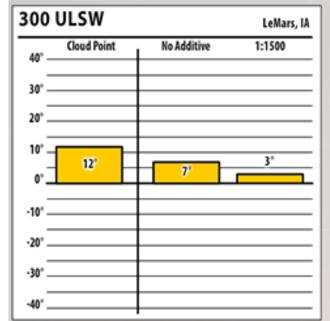














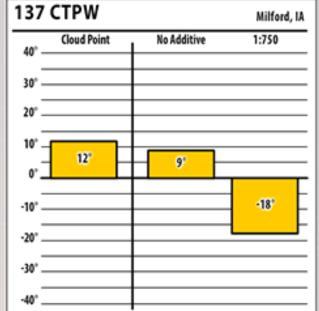












































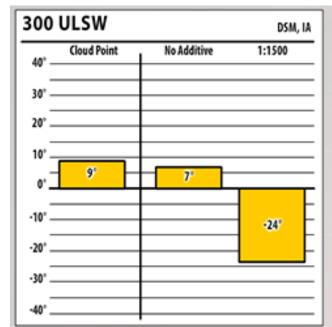








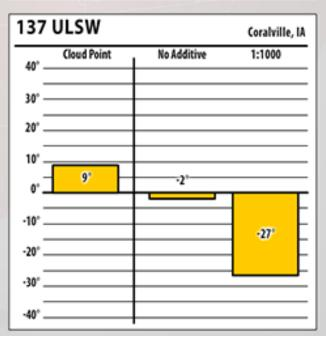


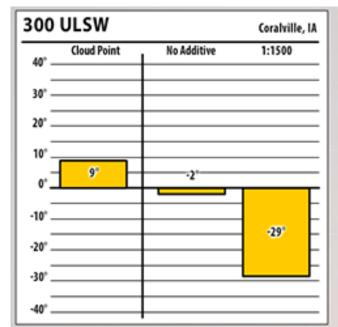












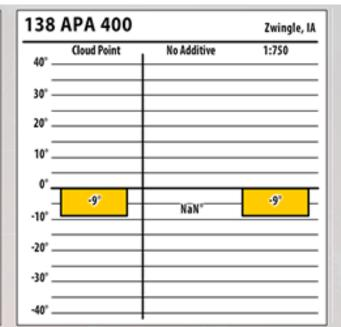





00	PTW		Coralville, I
40° —	Cloud Point	No Additive	1:3000
30° —			
20° _			
10° _			
0°_	9°	-2*	
-10° _			-24°
-20° _			
-30° _			
-40° _			





138	APA 400		Zwingle, IA
40° –	Cloud Point	No Additive	1:750
30° —			
20° _			
10° _			
0°	-6°		
-10° _		Nan*	1
-20° _			-38°
-30° _			1
-40° _			





138 APA 400			Zwingle, IA
40° —	Cloud Point	No Additive	1:750
30° —			
20° _			
10° _			
0° _			
-10° _		Nan°	
-20° _	-40°		-40°
-30° _			7 - F
-40°			






















































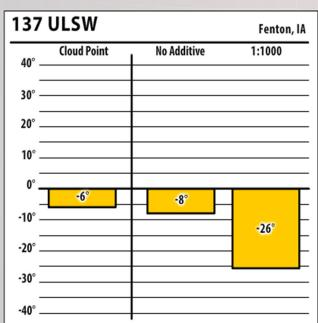








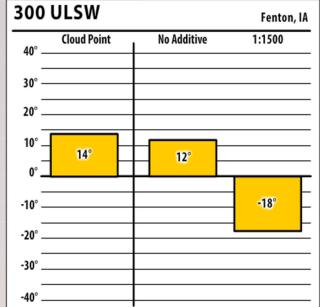
137	CTPW		Fenton, IA
40° —	Cloud Point	No Additive	1:750
30° —			
20° _			
10° _			
0° _	-6°	-8°	
-10° —		•	-26°
-20° _			1 ~ -
-30° _			
-40° _			

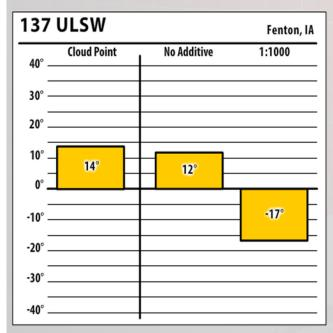








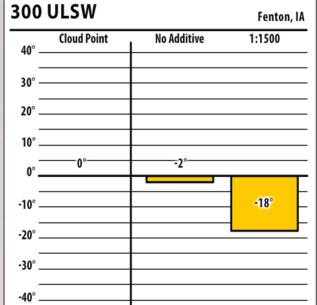











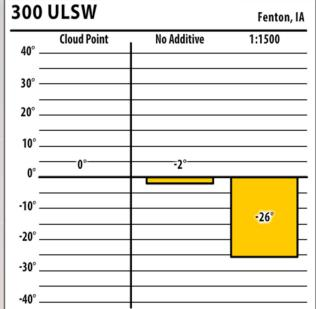











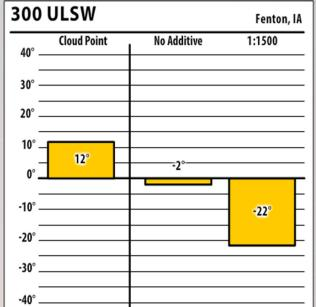


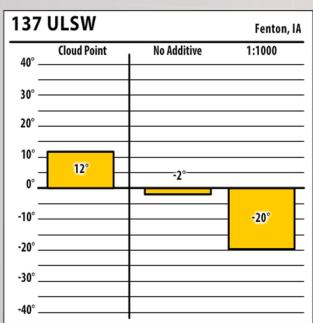


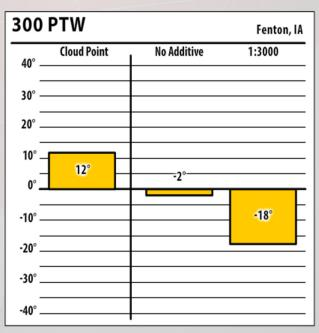


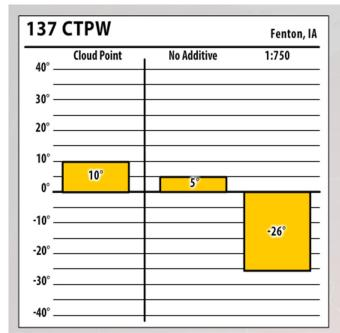


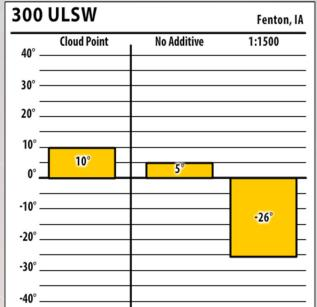


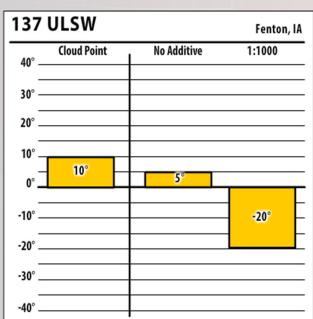


















competitor Ackley, I			Ackley, IA
40° —	Cloud Point	No Additive	Unknown
30° —			
20° _			
10° _	3°		
0° _			
-10° _		NaN°	-24°
-20° _			
-30° _			
-40° _			







137 ULSW Ackley, IA				
40° _	Cloud Point	No Additive	Top Treat 1:1000	
30° –				
20° _				
10° _	3°			
0°_				
-10° _		NaN°	-26°	
-20° _				
-30° _				
-40° _				

